

# ESA's Wind Lidar Mission Aeolus status and scientific exploitation after 2.5 years in space

A.G. Straume, T. Parrinello, J. von Bismarck, S. Bley, F. Ehlers, T. Fehr and the Aeolus teams

**European Space Agency** 

Anne.Straume@esa.int

14 April 2021, 15th International IWWG Workshop, virtual event

ESA UNCLASSIFIED – For ESA Official Use Only

# **Mission objectives**

### **Scientific objectives**

- To improve the quality of weather forecasts (impact)
- To advance our understanding of atmospheric dynamics and climate processes

### **Explorer objectives**

 Demonstrate space-based Doppler Wind LIDARs potential for operational use

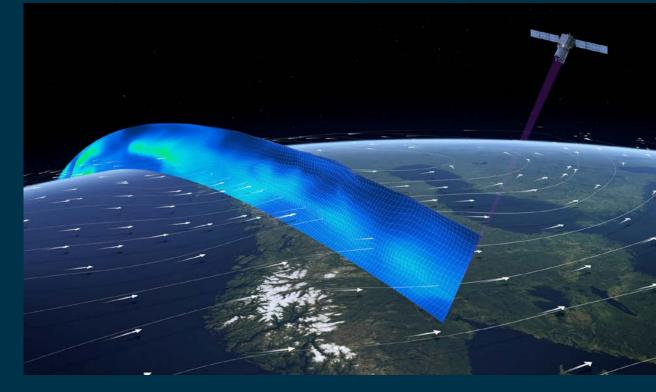
### **Observation means**

- Globally distributed profiles of horizontally projected line-of-sight winds in troposphere and low stratosphere
- Spin-off products are atmospheric extinction and backscatter coefficient profiles

#### **Payload**

• ALADIN: Atmospheric LAser Doppler INstrument



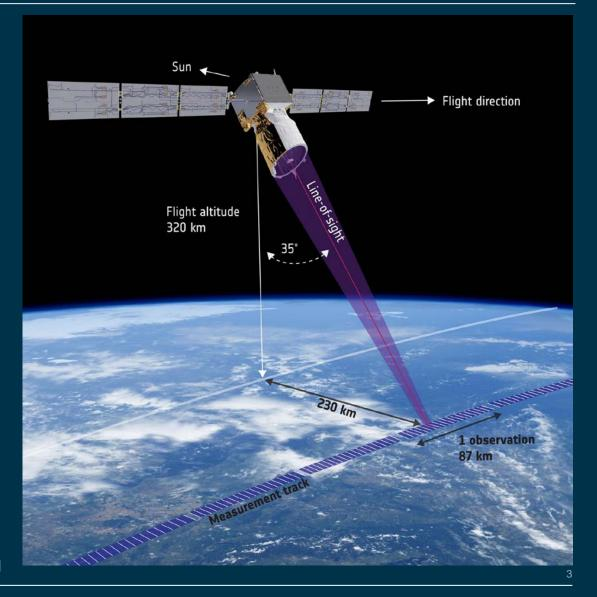




### Aeolus mission and measurements concept



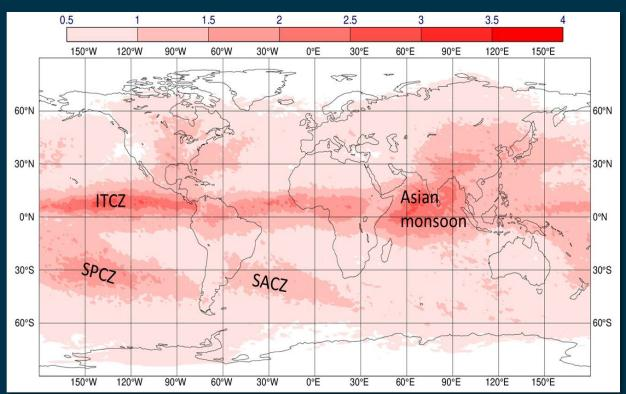
- Launched on 22 August 2018, 3 years lifetime
- Satellite at 320 km sun-synchronous orbit, dawn/dusk
- Satellite prime: Airbus UK
- Instrument Prime: Airbus France
- Aladin instrument:
  - Direct detection UV Doppler Wind Lidar (355 nm), ~70 mJ laser output\*, 50 Hz PRF, 2 receiver channels
  - Mie receiver to determine winds from aerosol & cloud backscatter (Fizeau)
  - Rayleigh receiver to determine winds from molecular backscatter (Double edge Fabry-Perrot)
  - The line-of-sight (LOS) points 35° from nadir to capture profiles of single component horizontal wind
  - Ground return used for attitude correction and instrument calibration \* April 2021



# **Examples of scientific benefits seen from Aeolus**



- Weather centers in Europe (ECMWF, DWD, Météo-France, UKMetOffice), the US, Canada and India see significant positive forecast impact of Aeolus winds when assimilated in their models
- Aeolus shown to provide important wind information in data sparse areas (Tropics, Southern Hemisphere, Polar areas, and in the upper troposphere and lower stratosphere) → largest forecast impact here
- Forecast centers assimilate Aeolus winds in their daily weather forecasts
  - Since 2020: ECMWF, DWD, Météo-France
  - Will start soon: UK MetOffice, Indian NCMRWF
- Aeolus captures vertically propagating waves driving large-scale dynamics
- Recent changes to stratospheric circulation observed by Aeolus (2019/2020 QBO disruption)



Standard deviation of change in zonal wind analysis (m/s) at ~10 km in the ECMWF model when assimilating Aeolus winds from 4 April to 19 August 2020, courtesy M. Rennie ECMWF

# Examples of scientific benefits seen from Aeolus



150°E

 Weather centers in Europe (ECMWF, DWD, Météo-France, UKMetOffice), the US, Canada and India see significant positive forecast impact of Aeolus winds when assimilated in their models

in dat Polar Examples and details in following presentations of this session strate

0.5

60°N

150°W

120°W

1.5

60°W

90°W

2

0°E

30°W

2.5

30°E

3

60°E

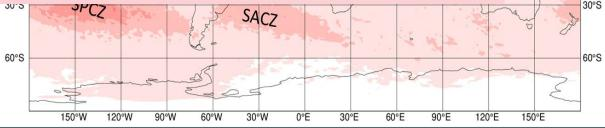
3.5

120°E

 Forecast centers assimilate Aeolus winds in their daily weather forecasts

Aeolu

- Since 2020: ECMWF, DWD, Météo-France
- Will start soon: UK MetOffice, Indian NCMRWF
- Aeolus captures vertically propagating waves driving large-scale dynamics
- Recent changes to stratospheric circulation observed by Aeolus (2019/2020 QBO disruption)

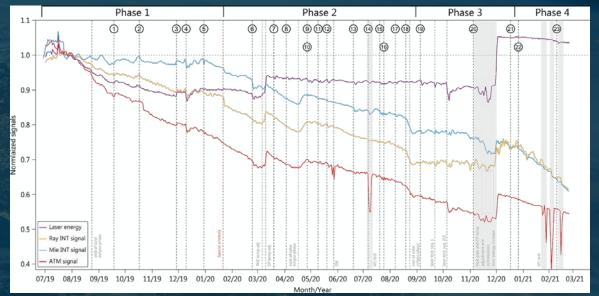


Standard deviation of change in zonal wind analysis (m/s) at ~10 km in the ECMWF model when assimilating Aeolus winds from 4 April to 19 August 2020, courtesy M. Rennie ECMWF

## Aeolus mission performance in-flight



- Satellite performs well and within specifications. Number of special operations tasks relatively high
- Redundant flight laser (FM-B)
  - UV energy stable, currently ~70 mJ
  - Recent software issue forced instrument switch to Survival Mode (22 March)
  - Probably caused by single event upset, and instrument back to full power on 2 April
- Remaining challenge
  - Continuous decrease internal and atmospheric return signal  $\rightarrow$  slowly increasing wind random errors
  - Investigations (ESA, industry and external expert teams) on-going, roadmap to mitigate loss established and kept up-to-date
  - Full signal recovery probably not achievable, but mitigations actions expected to yield performance increase (e.g. M1 thermal optimisation).
  - More radical options include possible orbit lowering and/or switch-back to main laser transmitter

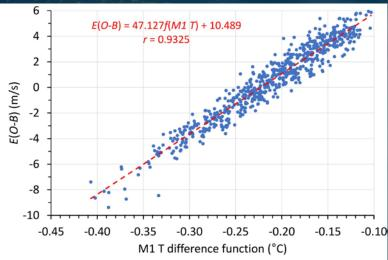


Courtesy: O. Lux (DLR and Aeolus DISC)

# Wind biases caused by telescope temperature variability cesa

- The Aladin M1 telescope (1.5 m Ø) known to be temperature sensitive (Top of Atmosphere (TOA) radiance variability), and active thermal control implemented in mission design
- Ground returns (zero Doppler shift) intended to correct potential residual wind speed errors in L2 wind product
  - Hampered by surface albedo variability and lower than expected in-flight performance → fewer valid ground returns
- Aeolus DISC team found root-cause for Aeolus wind bias variability along orbits using [Observation (O) Forecast model background (B)] statistics
  - Telescope thermistor readings following TOA radiance variability, differences temperatures center versus edge impact alignment
  - Telescope thermal control hence less effective than expected
- Aeolus DISC and ESA developed effective on-ground processing correction scheme (implemented since 20 April 2020)
- Further optimization of M1 telescope thermal control under investigation by industry





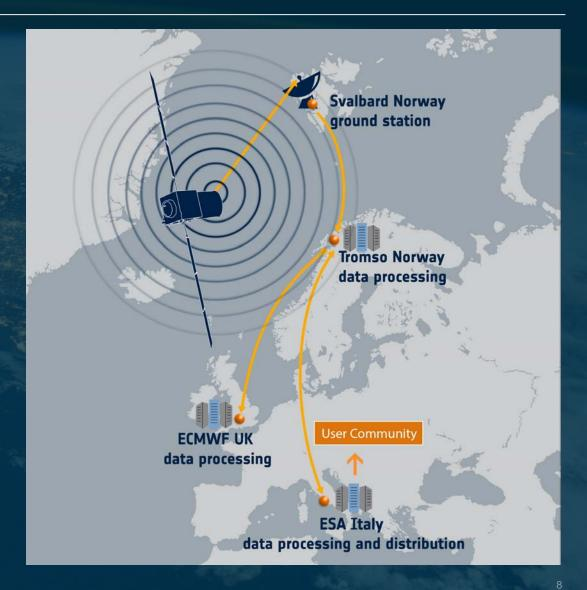
Courtesy M. Rennie (ECMWF and Aeolus DISC)

#### 💳 📕 🚬 🚼 🚍 🔚 🗮 🗮 🔚 📕 🔚 🚍 📲 📲 🔤 👘

## **Aeolus Ground Segment**



- On-ground data processing facility worked excellent from the start, allowing L2B wind product output in near-realtime (NRT) since ~2 weeks after launch!
- Data acquisition performance excellent: above 98% and on average 99.5% since October 2018
- Since 20 December 2018, CAL/VAL teams (including NWP centers across the world) access to the Aeolus scientific data in near-real-time (NRT)
- Since February 2019, more than 98% of the data have been available in NRT
- 12 May 2020: public release L1B and L2B (wind) data
- First reprocessed dataset (Q2+Q3 2019 data) released October 2020
- Second reprocessed dataset (mid-2019 to date) will be released fall 2021
- Third reprocessed dataset: Complete dataset



#### ▬ ▮ ≥ ‡ = ‡ || = ± = □ || || = = = # # ■ || || = + + + \* = = ||

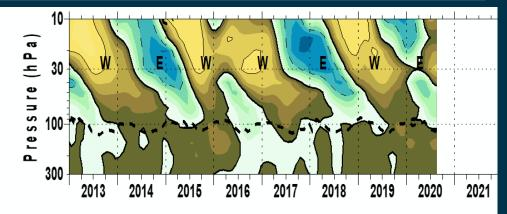
## Scientific results: example of reporting @ Aeolus 2020 workshop

Courtesy © T. Banyard

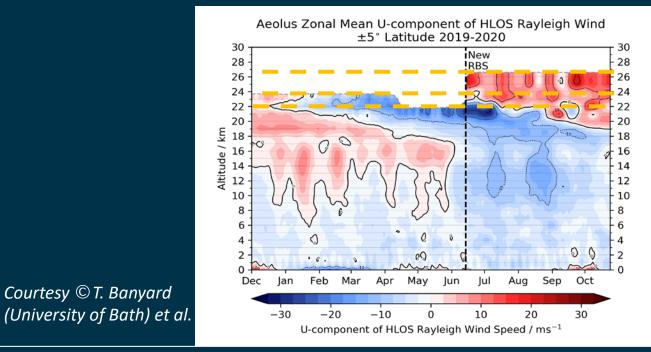


→ THE EUROPEAN SPACE AGENCY

- Climate change cause changes to Earth's largescale circulation and their natural variability such as the QBO, Monsoon, MJO, El Niño, tropospheric and stratospheric jet streams, etc.
- Stratospheric Quasi-Biannual Oscillation (QBO) circulation disruption appeared for the first time in 2016, and reoccurred in 2019/2020
  - https://www.essoar.org/doi/10.1002/essoar.10503358.2
- 2019/2020 QBO disruption studied with Aeolus
  - https://meetingorganizer.copernicus.org/EGU21/EGU21-16107.html
- 2021 sudden polar stratospheric warming studied with Aeolus
  - https://doi.org/10.5194/wcd-2021-16
- Atmospheric gravity waves studied with Aeolus
  - https://doi.org/10.5194/amt-13-1501-2020, 2020
  - https://www.essoar.org/doi/abs/10.1002/essoar.10506308.1



#### Paul A. Newman, Larry Coy, Leslie R. Lait, Eric R. Nash (NASA/GSFC) Wed Sep 2 16:20:14 2020



# Aeolus follow-on (Aeolus-2 / DWL)



- NWP centers have reported statistically significant impact of Aeolus data on their weather forecasts
  - User sent a letter of support for a follow-on mission to ESA and EUMETSAT in 2019
- At Space19+, ESA member states supported to further mature the Aeolus technology in support of a potential operational follow-on mission in the next generation EOP-SG polar system
  - Phase A/B1 activities on-going at ESA, with aim of improving performance and robustness
- Interest to start programmatic steps for operational follow-on expressed by EUMETSAT Council
  - Phase A activities on-going at EUMETSAT
  - Workshop with EUMETSAT memberstates mid-2022
- Joint Aeolus and Aeolus Follow-on Science Advisory Group supporting Aeolus-2 preparations



 New Antarctic ground station for Aeolus increases data flow

With Aeolus built as a research and demonstrator mission, it has shown its worth as an operational mission with the data being used for everyday weather forecasting, paving the way for a possible future fleet of operational Doppler wind lidar satellites in space.

Alain Ratier, Director-General of EUMETSAT, concluded, "EUMETSAT will now push Aeolus data in near-real time to the 4000 users of EUMETCast and to the full WMO community, to give the opportunity to every forecast centre to familiarise with the novel data and measure their value.

This user feedback, together with the results of on-going ESA instrument and satellite studies, will support our planning of a possible operational Doppler Lidar mission adding a missing wind profiling capability to our next generation EPS-SG polar system."

#### http://www.esa.int/Applications/Observing\_the\_Earth/A eolus/Aeolus\_goes\_public

# **Summary and conclusions**



- Satellite now flying since 2 1/2 years
- Overall mission performance is good allowing intended scientific exploitation
  - Slow signal loss remain challenging, mitigation measures being implemented
  - Mission recently extended until end 2022
- L2B wind product quality
  - Main bias sources understood and corrected, remaining bias close to requirement
  - Random error higher than required, but still allowing positive NWP impact
- L1B and L2B wind product publically released on 12 May 2020, L2A aerosol/cloud product -> May 2021
- Significant positive impact reported by 8 NWP centers running global models
  - Largest in tropical upper troposphere and lower stratosphere and southern hemisphere
  - Regional models report modest but positive impact (expected from single-satellite demonstrator concept)
- Operational NWP assimilation
  - ECMWF, DWD, Météo-France operational. Starting soon: Met Office Dec 2020, Indian NCMRWF Q1 2021, JMA 2021
- Aeolus successfully demonstrate space-borne DWLs for accurate wind profiling
  - Interest to start programmatic steps for operational follow-on expressed by EUMETSAT Council and ESA Member States. Technological and GS/Operations preparatory activities started (Phase A/B1)



# Thank you for your attention

### **ESA's Earth Observation Satellite Programme**





#### 

### Aeolus data products



#### • Primary product

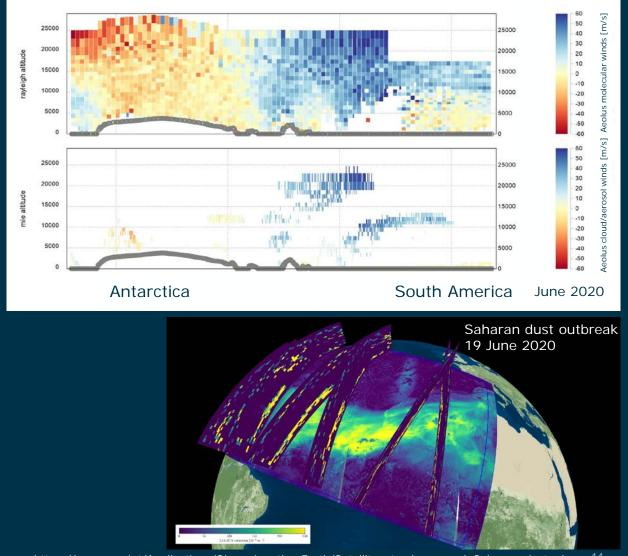
- Profiles of 1-D winds (east-west component) from the surface up to 30 km (winds from molecular and particle backscatter)
- Available in near-real-time, 3 7 m/s accuracy, low product biases (< 1 m/s)</li>

### <u>Spin-off product</u>

- Profiles of atmospheric backscatter and extinction coefficient products
- Allows to determine aerosol and cloud layer heights
- Experimentally used in CAMS to improve aerosol layer height and transport

#### Products under investigation / development

Ocean surface winds, ocean color at 355 nm



https://www.esa.int/Applications/Observing\_the\_Earth/Satellites\_track\_unusual\_Saharan\_dust\_plume <sup>14</sup>

#### 🛨 🔜 📲 📕 💻 🖆 📕 📕 🔤 🔤 📲 🔤 🚳 🚺 💶 📲 🖬 🎉 🔤 🖆 🗰 🖌 🛨



 $\Delta = -1.28 \text{ m/s}$ SD = 2.52 m/s

-20 -10 10 20

> Aeolus 1:30 LiWind lidar

RS Maido 1:00

→ THE EUROPEAN SPACE AGENCY

HLOS wind (m/s)

Aeolus CAL/VAL with French ground-based lidars at Observatoire de Haute-Provence and La Reunion, showing vertical propagation of gravity waves, detected with Aeolus

#### AboVE-Maido campaign: Aeolus validation using LiWind and radiosondes

Ascending orbit Example of Cal/Val measurements with 3 radiosoundings and continuous AboVE-Maido 2019 10 09, 14:53 - 16:31 UTC LiWind operation from dusk till dawn: meridional wind Aeolus overpasses AboVE-Maido, LiWind and radiosondes, meridional wind, 2019 10 ---- Aeolus 14:31 LiWind lidar
RS Maido 14:00 55 50 45 40 35 30 25 -30 Gravity waves Descending orbit 20 AboVE-Maido 2019 10 10, 01:00 - 01:55 UTC 20 15 10 14 15 16 17 18 19 20 21 22 23 0 2 3 UT hour During AboVE-Maido, 3 asc + 3 dsc Aeolus-collocated measurements have been done Perfect timing for the balloon launches and LiWind operation on Cal/Val nights ٠

Aeolus is capable of reproducing vertical structures induced by IGW

Slide shown by © S. Khaykin et al., (LATMOS, IPSL) at 2020 Aeolus CAL/VAL and Science Workshop https://amt.copernicus.org/articles/13/1501/2020/

### Aeolus Campaigns





- Proof of concept campaigns started 1980s
- Aladin Airborne Demonstrator (A2D) used on-ground and in aircraft since 2006 (DLR under ESA contract), more than 100 lessons learnt!
- Multiple campaigns ESA, DLR, IPSL, NASA before launch
  - Three campaigns DLR/ESA with A2D and reference lidar system after launch
- CNES Stratospheric Balloon experiment Strateole-2 / TAPAPA also in support of Aeolus CAL/VAL
- International tropical campaign for Aeolus wind and aerosol product CAL/VAL and science in July 2021, Cape Verde. International consortium under ESA contract



## **Aeolus Tropical Campaign – Airborne Fleet**



